### ENVISION CONTRA COSTA 2040 Kensington and East Richmond Heights Community Meeting 5/1/2019

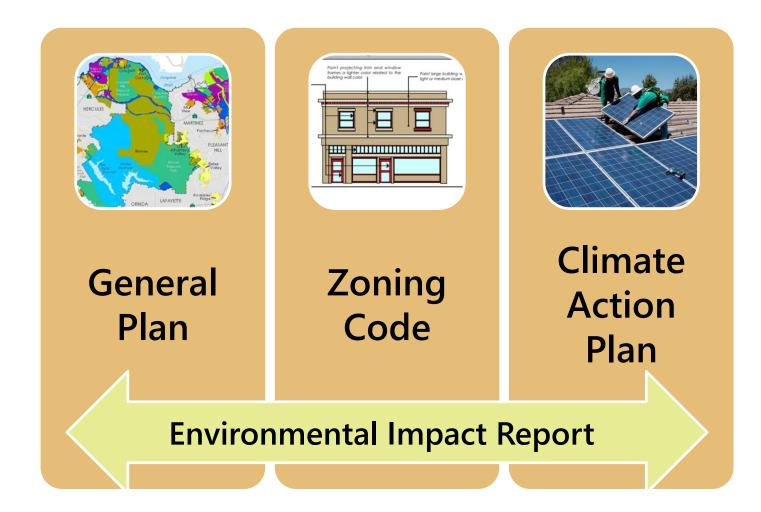
# Workshop Agenda

- » Welcome and Introductions
- » Presentation: What isEnvision Contra Costa 2040?
- » Q&A
- » Small Group Conversations
- » Reports Back
- » Next Steps





### **Envision Contra Costa 2040**



## What is the General Plan?

- » "Constitution" for development and conservation
  - Establishes countywide vision and supporting goals, policies, and implementation measures
  - Provides consistent direction for future development
  - Balances growth, conservation, and quality of life
  - Documents baseline environmental conditions



# **Components of the General Plan**

### » Required Topics

- Land Use
- Transportation
- Safety
- Noise
- Open Space
- Conservation
- Environmental Justice
- Housing (adopted 2015)

- » Optional Elements in Current General Plan
  - Growth Management
  - Public Facilities/Services



## Four Themes Throughout the Plan

- » Economic development
- » Sustainability
- » Community health
- » Environmental justice



### What is Environmental Justice?

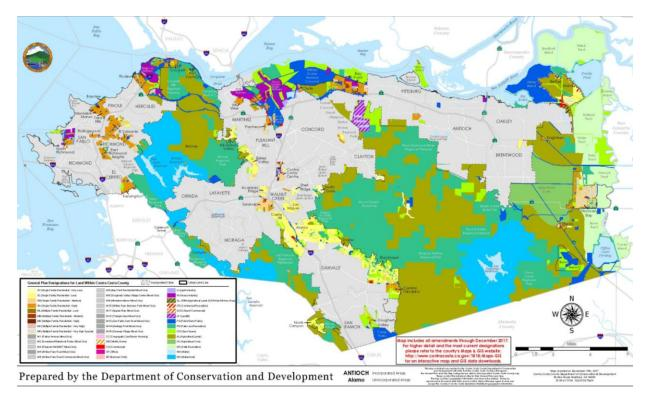
The fair treatment of people of all races, cultures, and incomes with respect to the development, adoption, implementation, and enforcement of environmental laws, regulations, and policies.

CALIFORNIA GOVERNMENT CODE §65040.12(E)

## Land Use Map

» Development standards for each land use designation

- Maximum residential density (housing units per acre)
- Maximum nonresidential floor area ratio (FAR)
- » Framework for zoning map



## How Does the General Plan Affect You?

- » How you and your neighbors can develop and use property
- » How easy it is to get to your job and services
- The number and types of jobs
  available in your community
- » The look and feel of neighborhoods





## How Does the General Plan Affect You?

- » How roadways are designed and improved
- Number and quality of parks available to you
- » Risk to you and your
  property from hazards
- How cultural and natural resources around you are conserved





# What is the Zoning Code?

- » Zoning map and districts
- » Regulations that control physical development
  - Allowed uses
  - Permitting requirements
  - Specific site development standards setbacks, parking, lighting, signage, fences, trash enclosures, etc.

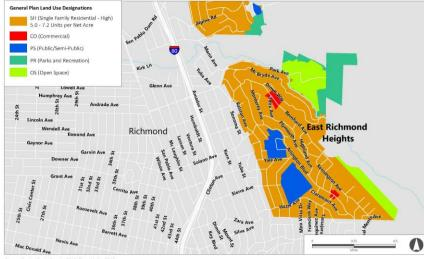
### » General Plan vs. Zoning Code

- Zoning Codes implement the General Plan with specific development regulations, e.g.:
  - General Plan = "Commercial"
  - Zoning Code = "Local Commercial"

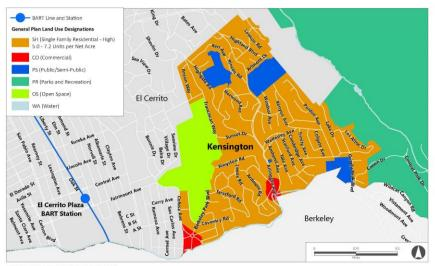
### **General Plan Land Use Map**

### **Zoning Map**

KENSINGTON AND EAST RICHMOND HEIGHTS COMMUNITY MEETING

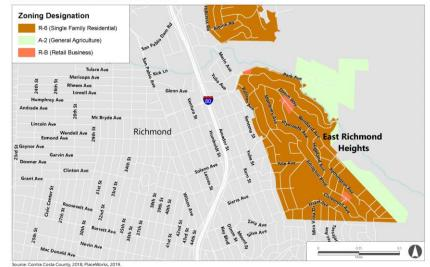


Source: Contra Costa County, 2018; PlaceWorks, 2019.



Source: Contra Costa County, 2018; PlaceWorks, 2019.

KENSINGTON AND EAST RICHMOND HEIGHTS COMMUNITY MEETING



- BART Line and Station **Zoning Designation** R-6 (Single Family Residential) F-R (Forestry Recreational) A-2 (General Agriculture) O-1 (Limited Office) N-B (Neighborhood Business) El Cerrito R-B (Retail Business) P-1 (Planned Unit) **Zoning Overlays** Tree Obstruction of View Ordinance and Kensington Combining District Kensington Berkeley **El Cerrito Plaza BART Station** 85

Source: Contra Costa County, 2018; PlaceWorks, 2019.

# Climate Action Plan (CAP) Update

### » What is the CAP?

- Sets greenhouse gas (GHG) emissions reduction targets for the county
- Establishes a plan to reach those targets
- Implements the climate-related policy direction of the General Plan

### » Why is the CAP being updated?

- State law has changed since the CAP was adopted (in 2015)
- New reduction strategies are available
- Evolving understanding of resilience and adaptation
- Opportunity to improve how the CAP is implemented
- More extensive support for greater equity
- CAP can better integrate with the new General Plan



# Environmental Impact Report (EIR)

- » California Environmental Quality Act (CEQA) requires disclosure of a project's potential impacts on the physical environment
- » EIR must:
  - Disclose information about the effects the project could have on the physical environment
  - Identify mitigation measures, if necessary
  - Describe feasible alternatives to the proposed project

### » Public review

- Initial 30-day scoping period tell us what to analyze
- Minimum 45-day review of Draft EIR comment on the analysis

### **Envision Contra Costa 2040 Process**

Phase	Schedule
Existing Conditions	Winter 2018 – Spring 2019
Countywide Updates & Community Profiles	Spring – Fall 2019
Draft General Plan and Zoning Code	Summer 2019 – Winter 2019/2020
Climate Action Plan	Summer 2019 – Winter 2019/2020
Environmental Impact Report and Fiscal Analysis	Fall 2019 – Summer 2020
Public Review and Adoption	Summer – Winter 2020

# **Opportunities for Public Involvement**

### » Community-Based Meetings

- Identify issues and vision
- Formulate community goals and objectives

### » Open Houses

- Present project overview and identify issues, hopes, and concerns
- Generate ideas for General Plan, Zoning Code, and Climate Action Plan
- Present Draft General Plan and Draft Climate Action Plan



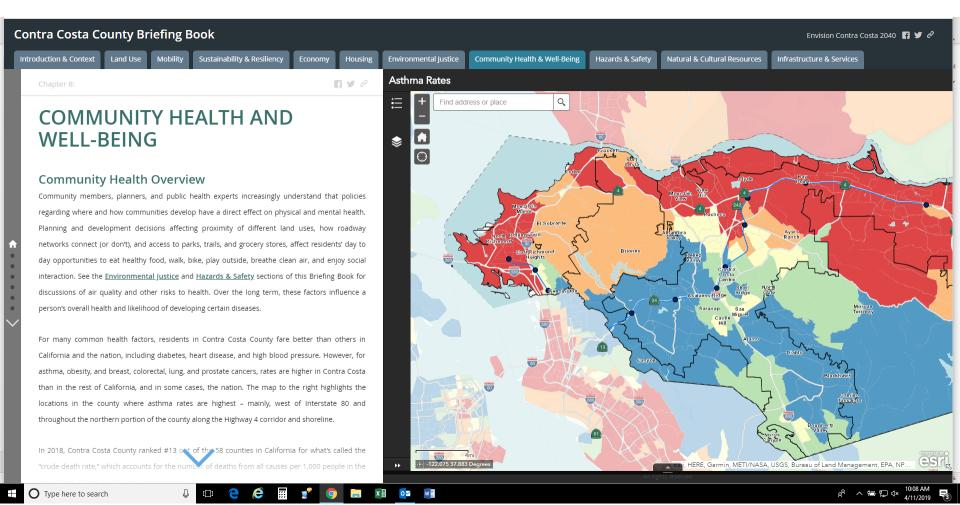
# **Opportunities for Public Involvement**

- » Envisioncontracosta2040.org
- » Online questions
- » Focused Meetings
- » Sustainability Commission
- » Planning Commission
- » Board of Supervisors



## **Online Briefing Book**

#### Envisioncontracosta2040.org > Documents

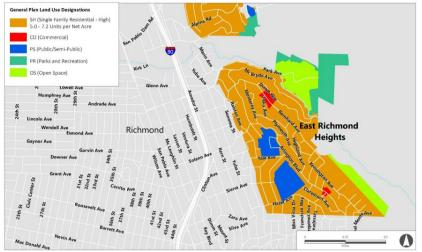


## **Workshop Exercise**

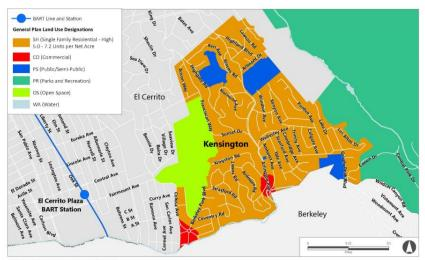
- » Break into small groups and discuss:
  - What do you like most about Kensington and East Richmond Heights? What would you like to see supported, preserved, or enhanced as part of this planning effort?
  - What are the challenges facing Kensington and East Richmond Heights? What would you like to see changed in order to make it a better place to live and work?
  - Do you think there are changes are needed to the planned land uses shown in the General Plan land use and zoning maps? If so, what changes are needed?

### **Workshop Exercise**

KENSINGTON AND EAST RICHMOND HEIGHTS COMMUNITY MEETING

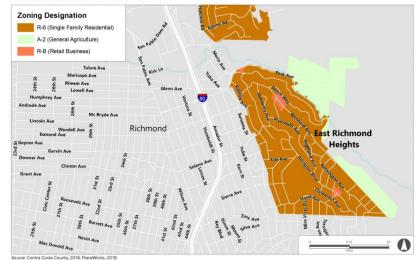


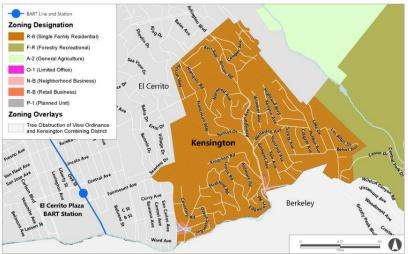
Source: Contra Costa County, 2018; PlaceWorks, 2019.



Source: Contra Costa County, 2018; PlaceWorks, 2019.

KENSINGTON AND EAST RICHMOND HEIGHTS COMMUNITY MEETING





Source: Contra Costa County, 2018; PlaceWorks, 2019.

# **Workshop Exercise**

### » Reports Back

- Choose a representative from your small group
- Representative summarizes highlights of your small group discussion to the larger group
- Keep reports brief (1 to 2 minutes)



# Next Steps

- Continue first round of community meetings
- » Open House series
  - First round: May 2019
- » Focused meetings
- » Upcoming meetings
  - May 2, 2019: West County Open House
- » Monitor website for updates:





### Envisioncontracosta2040.org