

## Bay Point Community Meeting #2: Guiding Principles

Ambrose Recreation and Park District 3105 Willow Pass Road, Bay Point, CA Monday, August 12<sup>th</sup>, 2019

The second community meeting for Bay Point residents as part of Envision Contra Costa 2040 took place on Monday, August 12th, 2019, from 6:30 to 8:30 PM at the Ambrose Recreation and Park District. The purpose of this workshop was to collect feedback on draft guiding principles, which articulate the values, priorities, and aspirations for the future of Bay Point shared by community members at the first community meeting. The guiding principles are organized in five categories: Community Character, Mobility, Housing, Recreation and Access to Nature, and Safety and Resiliency. In addition, participants were asked to share ideas for potential policies, actions, and other strategies that support those guiding principles.

County staff and consultants facilitated the workshop and approximately 15 residents attended and participated. After a presentation about the Envision Contra Costa 2040 process, community members worked in three small groups discussing guiding principles, policies, actions, and other strategies specific to Bay Point. Input and ideas are summarized below. Detailed notes from the small group discussions, as well as a comment card submitted at the workshop, are attached to this summary.

## **Community Character**

- Preserve rolling hills and other open spaces.
- Build more community-oriented parks and augment services at the community center.
- Prioritize development of more grocery store options in Bay Point.
- Encourage development of amenities within walking distance of housing.
- Incentivize development of clean, light industrial uses.
- Expand library services and hours of operation.
- Encourage new commercial uses on vacant lots near BART.
- Enhance connections across Highway 4 to integrate the two sides of the community.
- Develop a platform for more consistent community involvement and input.

## Mobility

- Prioritize security and cleanliness on buses and BART.
- Create more frequent, direct bus routes and timed connections with BART.
- Extend the eBART line to connect from the Antioch Station to Martinez.
- Increase ADA-accessible options on public transit.
- Build shelters and other amenities, such as benches, at transit stops.
- Install protected bike lanes on major roads, including Willow Pass Road.
- Upgrade sidewalks and augment street lighting, especially on Willow Pass Road and Bailey Road.

## Housing

- Protect existing residents from gentrification and displacement with tenant protection services and emergency rental assistance that is broadly accessible to those in need.
- Support development of a variety of affordable housing types for single people and large families, accessible to people with disabilities.
- Allow higher density housing to promote infill development.
- Rehabilitate vacant units.
- Provide wrap-around services to holistically approach the needs of each homeless individual.
- Co-locate supportive services and programs with housing to provide accessible wrap-around services for those in need.

## Recreation and Access to Nature

- Reduce crime in parks and along the waterfront to make them safe places to recreate.
- Beautify parks by cleaning up trash and adding more landscaping and safety features.
- Offer more opportunities for youth recreation through sports, a skate park, and a youth center.
- Develop natural trails along the waterfront to enhance access to nature and connect to nearby regional parks.
- Augment signage to enhance wayfinding and safety on trails.
- Install infrastructure at the train tracks to promote safe pedestrian crossings.
- Promote amenities offered by the park district and educate residents about services offered.

## Safety and Resiliency

- Mitigate impacts from the Tesoro refinery, including air pollution, pipeline risks, and accidents.
- Strengthen safety in schools to prevent gang activity, and keep youth engaged with after-school programs.
- Increase the local police presence and quality of officers, including officers that patrol on bicycles.
- Add lighting along streets and in parks to increase safety at night.
- Improve water quality.

## NO TAR SANDS TANKERS IN OUR BEAUTIFUL SF BAY and WATERWAYS

Please Share Widely - On Friday 7/19/19 The U.S. Army Corp(s) of Engineers in San Francisco held a public comment session about where to relocate the land they want to claw out of our SF Bay in order to allow Tar Sands Tankers to continue further upstream. SF Bay to Stockton is their goal and Stockton's workforce is excited about receiving offloads. Our goal is to #HaltTheDredging. What they didn't have was a public comment session on whether we want them to dredge the Bay in the first place. The employee in charge of the day who is new to the job said that problem has been corrected and there will be another opportunity for people to comment on that step. I don't have the specifics on when that meeting will be but I'm sure it will be published by someone else soon.

The Protect the Bay Coalition came out in numbers as did many other reps from NGO's, independent allies, and of course the folks from Rodeo where Phillips 66 refinery has been threatening their way of life for years and years. So many speaking out with love and fire in their bellies and clarity of mind you wouldn't believe. Western States Petroleum was there. Sizzle. People looking for dredging jobs were there. Sad. It was a gruesome, great and sad 2 hours.

The Corp doesn't document meetings, so the speakers were asked to email their comments in order to get on the record.

SFBaytoStockton@USACE.army.mil. I don't have a deadline on this, but I'd say it's urgent, so the sooner the better.

There will be information coming out from people more in the know.

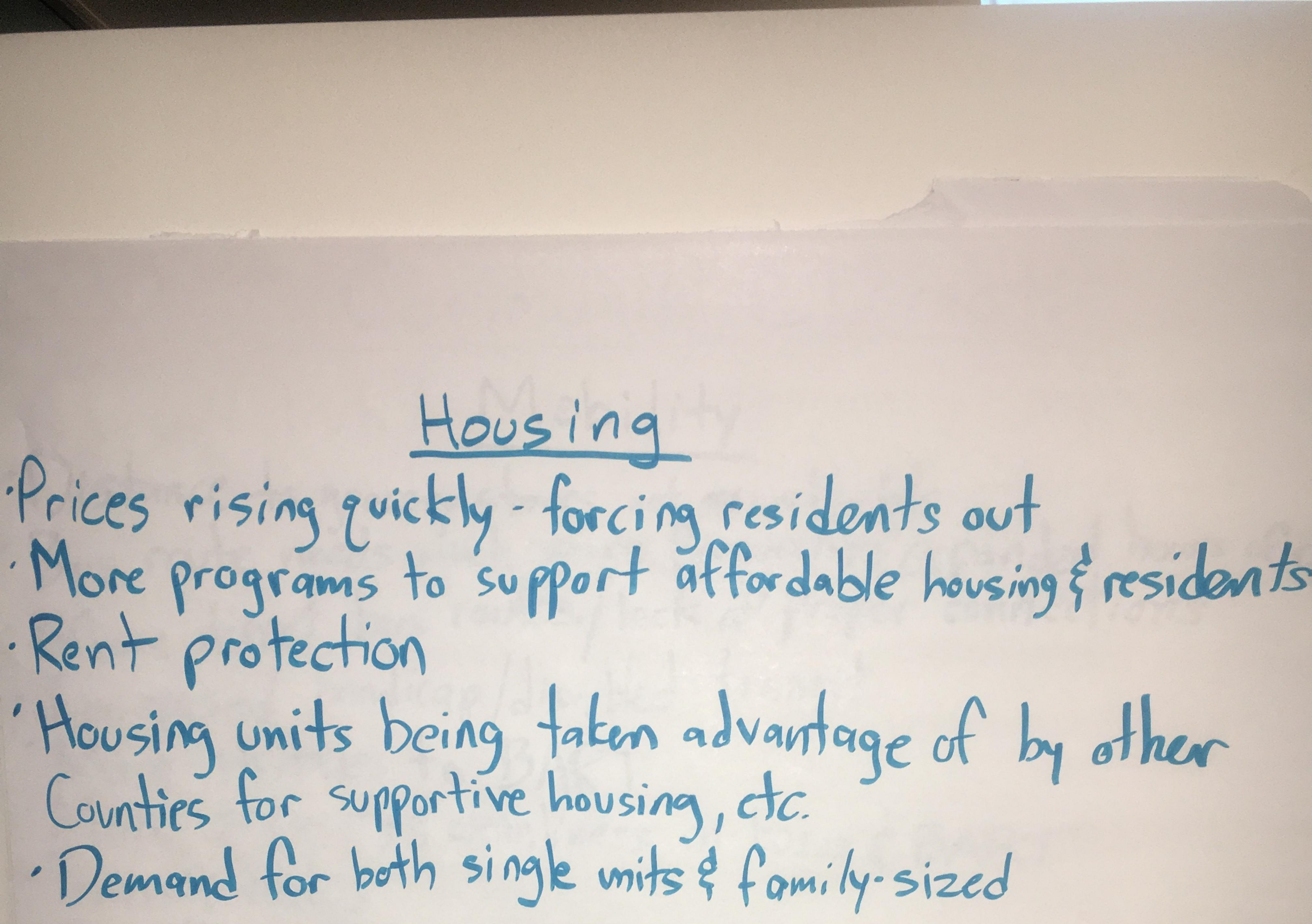
Respond to USACE.


As other beloved water protectors have done and are still doing we will be giving them an opportunity to change the way they do business. To us it's Life, to them it's business.

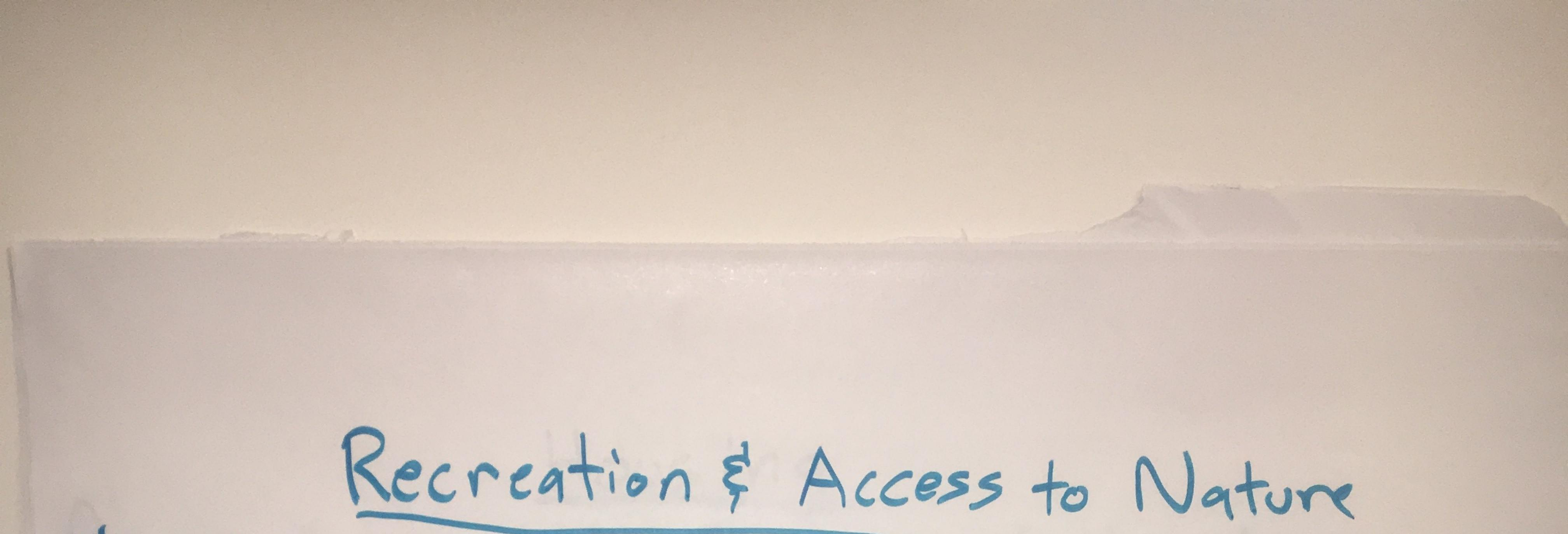
## Here's hoping.

Even if your message only says #HaltDredgingInTheBay, #NoTarSandsInTheBay, #ProtectTheBay it will get the message heard loud and we can't be any clearer.

#MniWiconi #WaterIsLife For more information go to Sunflower-Alliance.org

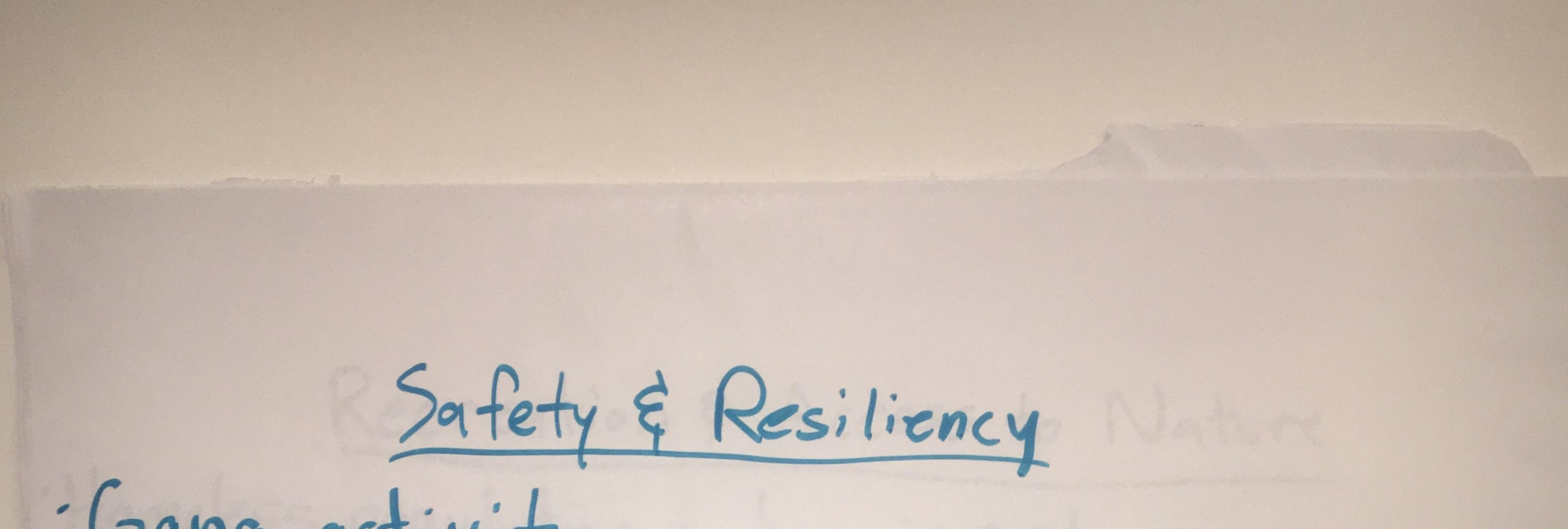







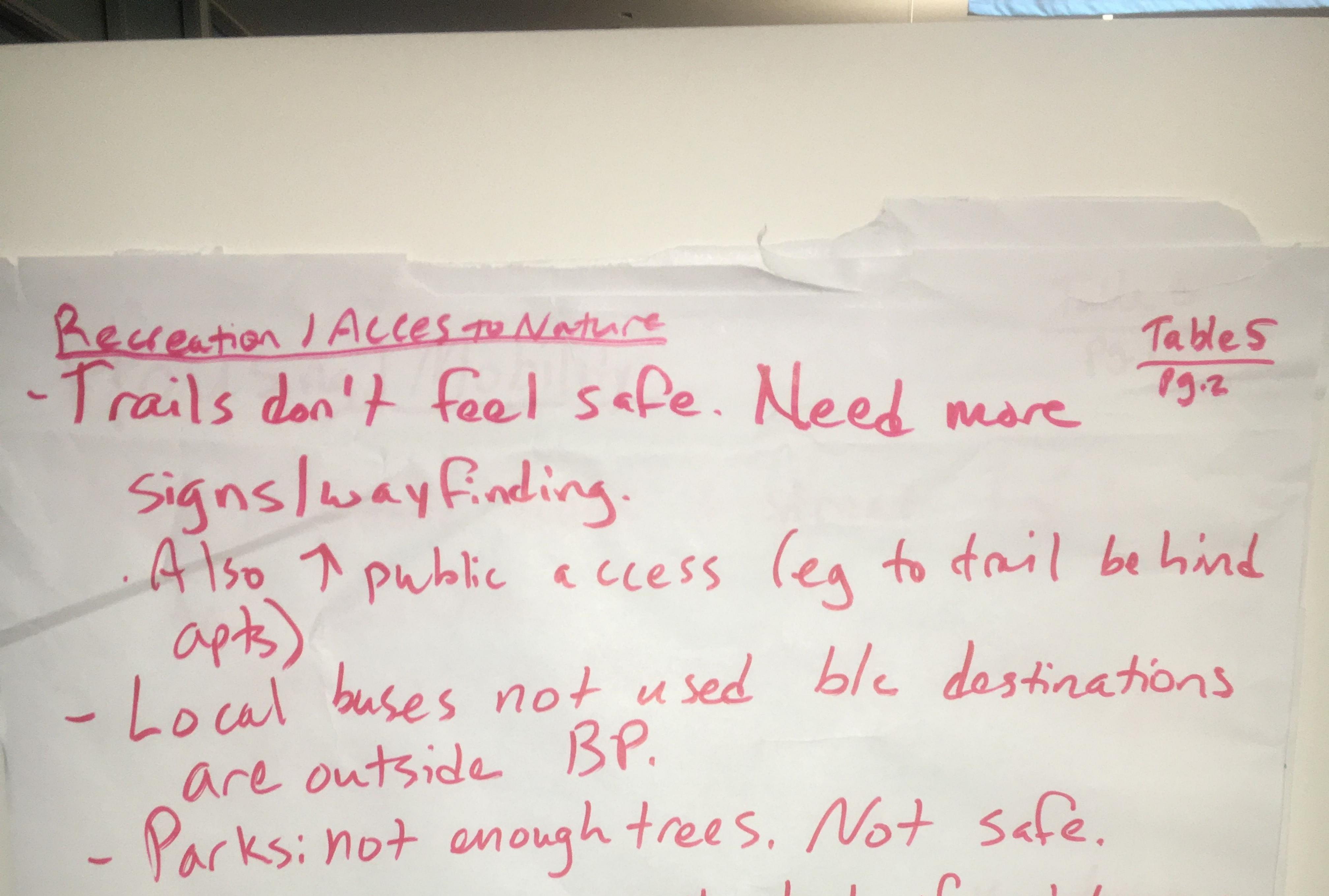
## Homekess population is large in parks Crime in the parks/bodies in the water (SAFETY Expand waterfront recreation opportunities Safety crossing tracks Increase youth activities/recreation (skate parks)





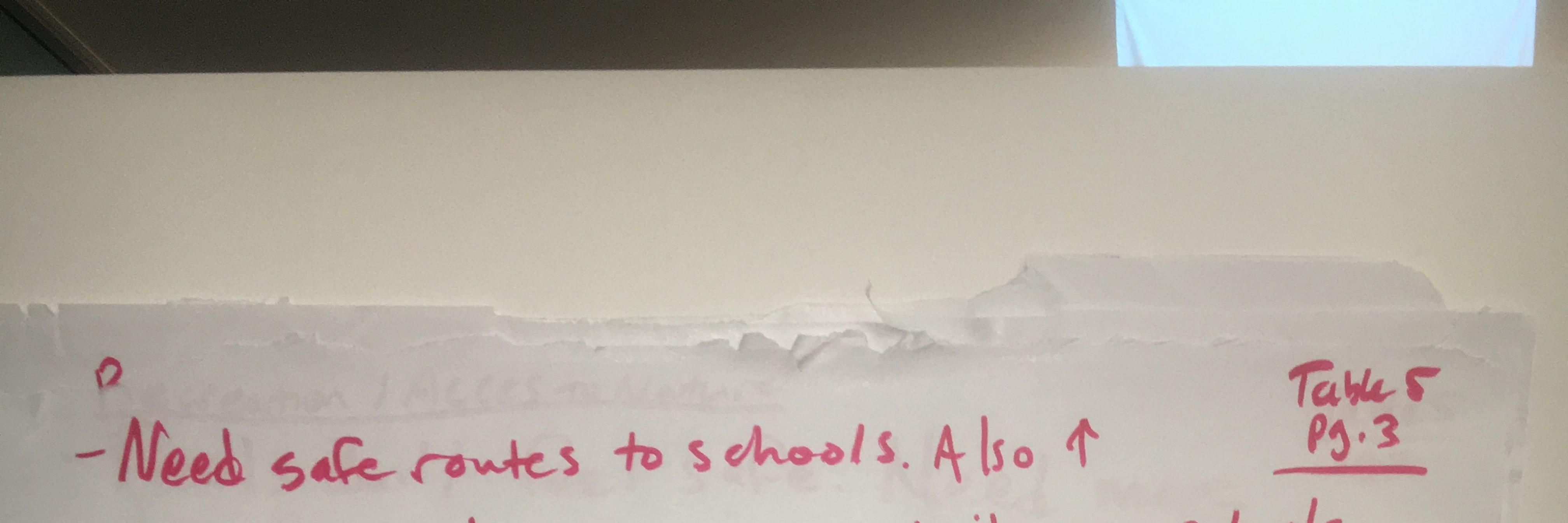
Gang activity Homeless population · School safety for youth (inner-city transfers) Gaugs · Increased police presence & quality of officers Home less population in recreation areas ·Parks aren't safe need safety for utilization ·After school programs for youth · Co-locating service programs/land use to allow · Refinery - air quality, pipelines, accidents · Water quality (smells, tastes poor)





Trash, homeless people, lack of maintenance. Add trees, water teatures, lighting · Add new guiding principle re: parks. - Would like more "natural trails- eg hills, water font. Not just urban tails.


- Eppand water fort access
  - Incentives for load businesses.
  - McLook for opportunities for trail
    - Connections to regional parks.
    - Cornect Pittshug, BP to rest of G. via tails 'eg Concord, new having



Mainknane, lighting, etc. on thils new schools. · Pedestrian safety <u>Character</u> - Don't level hills to build homes. Ruins hills, Small-town Characto. · Ale. . also I across Store in 10-mi radius,

· Abo only I growery Store in 10-mi radius, closes early. Ruins small-tom charter. -Need more bike the pld trails - More community-oriented parks + essential Services, whin walkable distances. Also community Centers.

-60. Should inform Community abt what doing. Community not involved ble we dan't Know abt it. . Web + physical clearinghouse. - Library: A hours; shase Ga info abt lo. activities



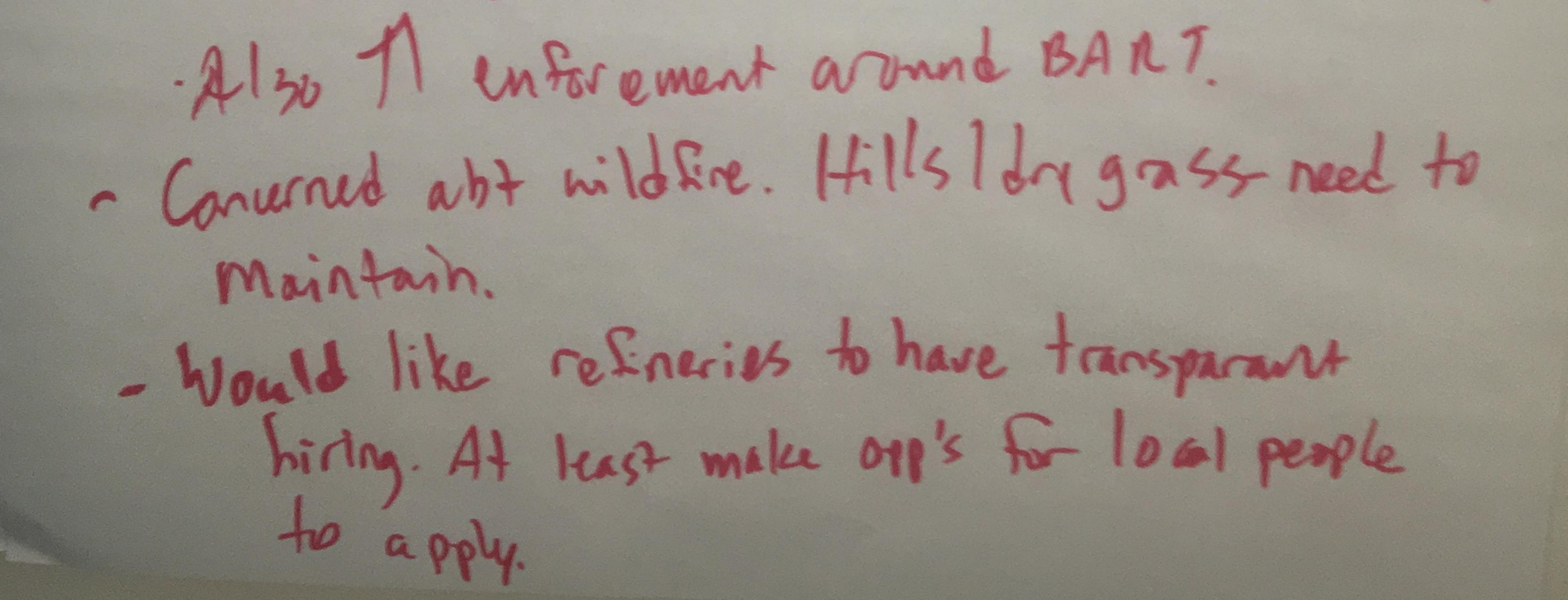
residents abt services @ this facility, esp. 5 of Huy 4. - Attract more options for grocesy stores - Loordinate «1 BART - put in shoring in vacant Space next door. deve lopment reeded, generally.

## - More commercial

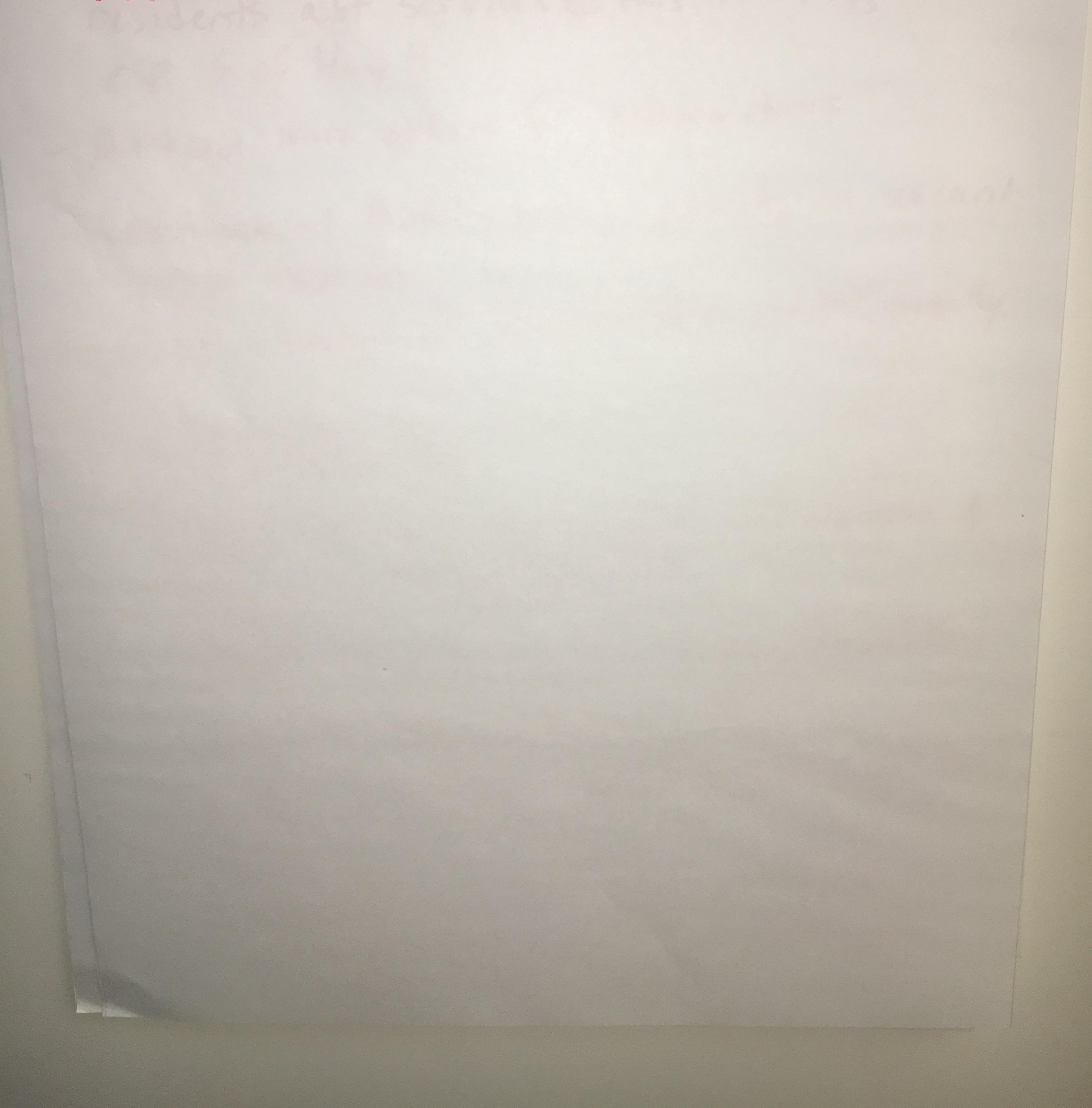
Safety Resiliency


## - End of live issue: non-residents and up here & there are a lot of breaking.

· Need trash and, esp. Willow Pass Bully




- Need more Out community outreach re: 15-refineries Let us know what happening. 

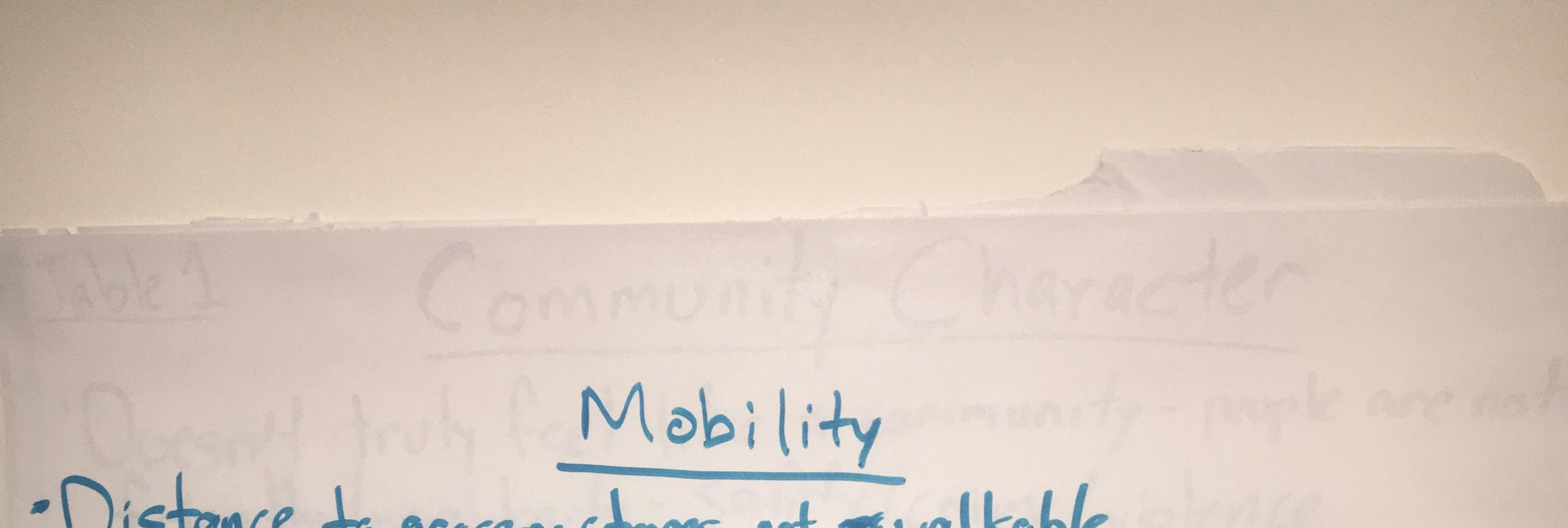




Doesn't truly feel like a community-people are not friendly/neighborly-safety/crime/violence Price of housing rising-should be more protected Three stories (4?) acceptable Separation of communities on each side of Huy 4 Limited access to fresh food (food desert)


# Community at reach programs to increase civic engagement

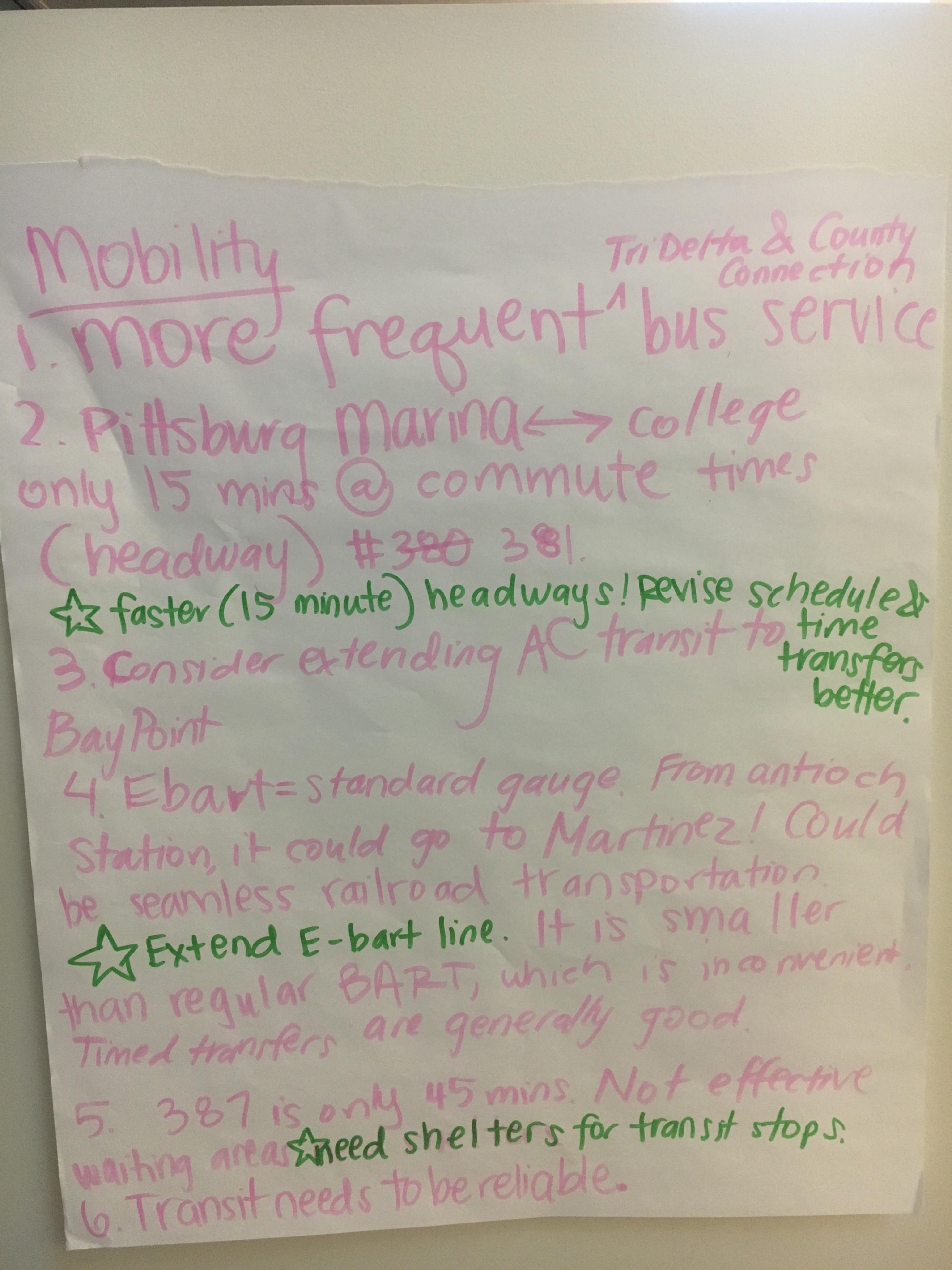





Distance to grocery stores not mulkable
Bus rate needs much more frequency & expanded hours of op.
More direct bus routes/lack of proper connections
More direct handicap/disabled transit
More shuttles to BART
More security & cleanliness on buses & BART
Transit hubs


## Shuttle that loops around town w/ access to grocery stores and other main destinations (FREE)



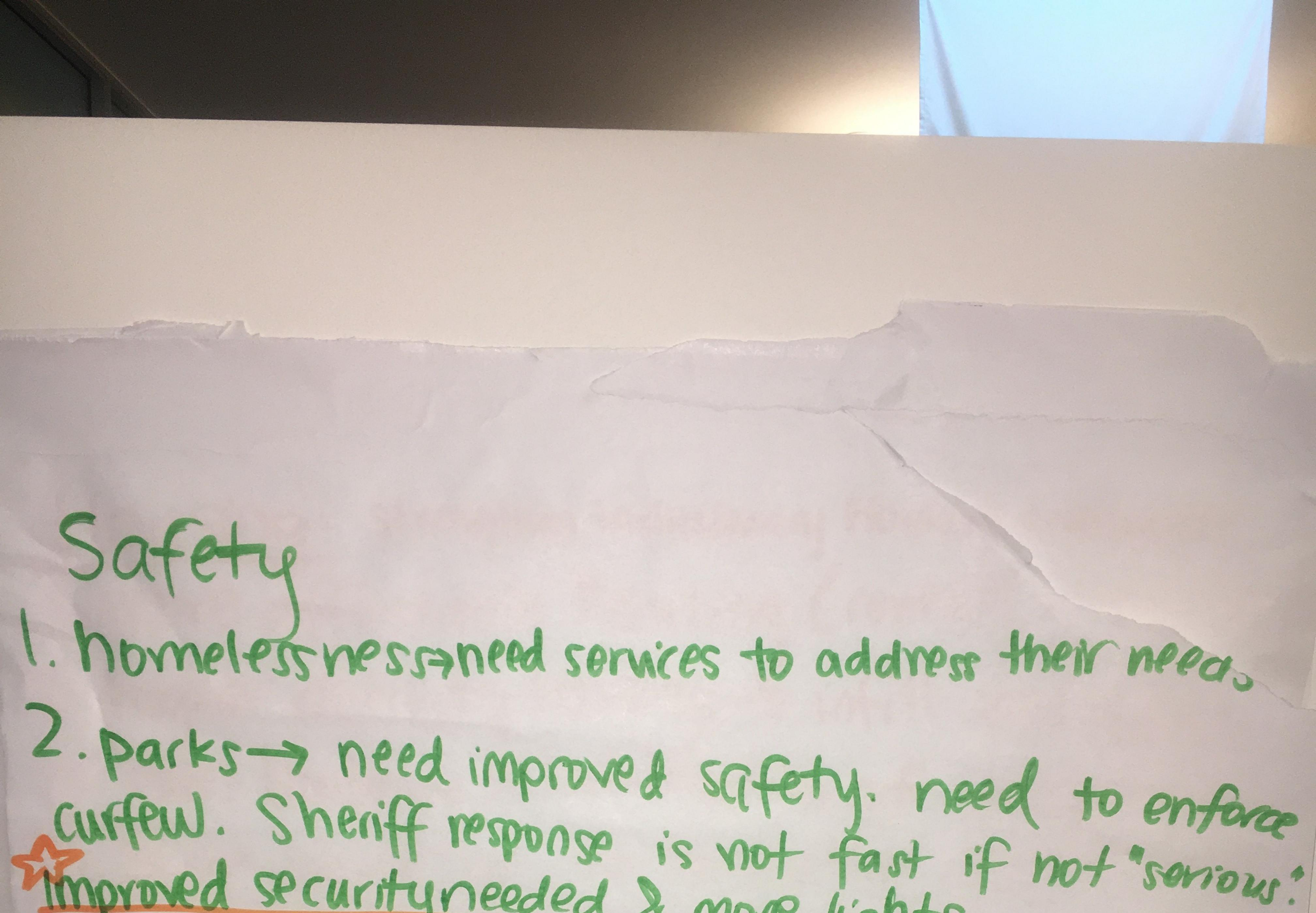





Abike lanes needed on attgall major voads in Bay Point: Willow Pass Road, 9. Focus roadway improvements on bike lanes Bother bike infastructure. 10. Stricter laws needed to deter motorists from negligent driving... protect bicyclists! bilæ lane should be = to car lane 11. Kids ride scooters & skate boards. 12. more law enforcement for driving reckless 14. lighter consumation not effective. Street lighting, esp on Willow Pass Road, Bailey Road



I. more affordable housing (rentals, ownership.) 2. higher density housing -> infill deve logment or even building rehabilitation of vacant units 3. Some wonit go to homeless shelters bc they don't follow rules. Apprioritize anti-displacement policier & tenant protection services, emergency rental assistance, broadly 4. Create programs that provide wrap-around services to holp pp1 & hold accountable 5. affordable housing for single adults, with no children (men of women). There of a variety of housing types (studios, IBP...), up to stories is ok. 6. no mes need to be ADA accessible (w) elevators above if needed) 7. amenities in walking distance of homes so Can walk to grocery store. 8. resources for tenants on-site (community fernce programs)



Annew industrial needs to be clean 5. heavy industry must mitigate their pollution air " days





Union Pacific Railroad

.

Urban Limit Line

BART Line and Stallon

General Plan Land Use Designalons

SL (Single Family Residential - Low) 1.0 - 2.9 Units per Net Acre

SM (Single Family Residential -Medium) 3.0 - 4.9 Units per Net Acre

Source: Contra Costa County, 2018; PlaceWorks, 2019.


**Bates Ave** 

Arnold Industrial Way

St George Dr

ayview C:

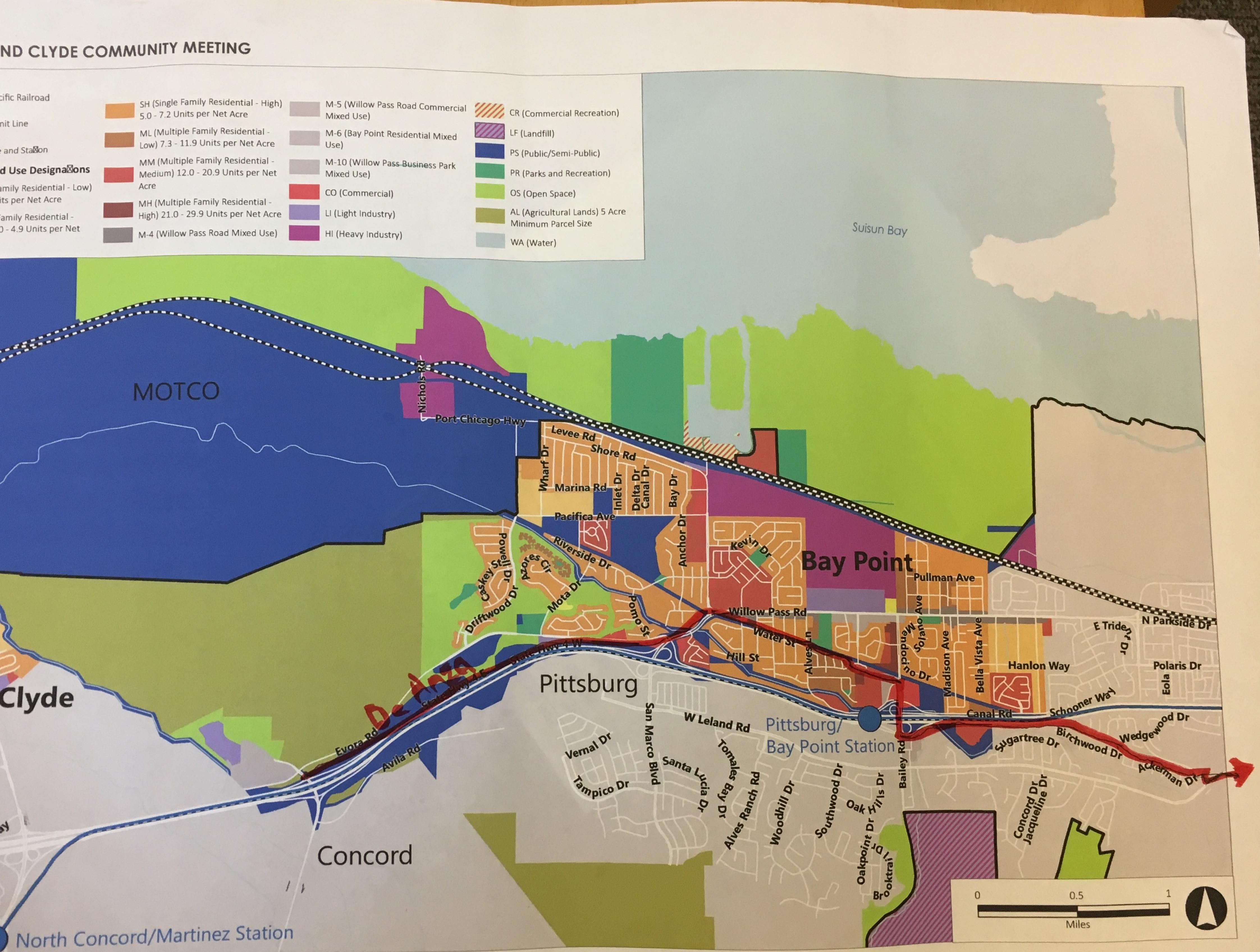
Pike\_



Clyde

- 5.0 7.2 Units per Net Acre
- Acre

- Mixed Use)



## General Plan Land Use Designations for Bay Point and Clyde